Resettlement Planning Document

Updated Short Resettlement Plan for Alwar Waste Water Sub-project Project Number: 40031 April 2009

India: Rajasthan Urban Sector Development Investment Program

Prepared by Local Self Government Department

The resettlement plan is a document of the borrower. The views expressed herein do not necessarily represent those of ADB's Board of Directors, Management, or staff, and may be preliminary in nature.

ABBREVIATIONS

BPLBelow Poverty LineCBOCommunity Based OrganizationCPRCommon Property ResourcesDOIDepartment of IrrigationDPEPDistrict Rural Development AgencyEHEnvironmental Management Action PlanEWSEconomically Weaker SectionGolGovernment of RajasthanIAYIndigenous PeoplesIRIncome RestorationIBCJapan Bank for International CooperationLAGJapan Bank for International CooperationLALand AcquisitionLALand AcquisitionLALand AcquisitionLALand AcquisitionLALand AcquisitionMLDMillion Cubic MetersM&EMonitoring and EvaluationMAEMonitoring and EvaluationMAEMonitoring and EvaluationPAFProject Affected FamilyPAFProject Affected FamilyPAFProject Affected FamilyPARProject Affected PersonPDPProject Affected PersonPDPProject Management UnitPMUProject Management UnitPRIPanayat Raj InstitutionRRResettlement PlanRORResettlement PlanRORResettlement PlanRORResettlement PlanPDPRight of WayRARResettlement PlantRORScicie Coronic SurveySHGSelf Help GroupSKGSelf Help GroupSSRYSwama Jayatit Gramin Rojgar Yojana <t< th=""><th>ADB AP BDO</th><th>Asian Development Bank Affected Persons Block Development Officer</th></t<>	ADB AP BDO	Asian Development Bank Affected Persons Block Development Officer
CPRCommon Property ResourcesDOIDepartment of IrrigationDPEPDistrict Primary Education ProgramDPIPDistrict Rural Development AgencyEHEntitle HouseholdEMAPEnvironmental Management Action PlanEWSEconomically Weaker SectionGolGovernment of RajasthanIAYIndigenous PeoplesIRIncome RestorationIRIncome RestorationIRDPIntegrated Rural Development ProgramISAIntial Social AssessmentJBICJapan Bank for International CooperationLALand AcquisitionLALand AcquisitionMMMMillon Cubic MetersM&EMonitoring and EvaluationMLDMillid SteelNGONon-Government OrganizationPAFProject Affected FamilyPAAProject Affected PersonPDPProject Affected PersonPDPProject Affected PersonPDPProject Displaced PersonPDPProject Inplementation UnitPMUProject Inglement UnitPRIPanagasthan Urban Infrastructure Development ProjectRUSDPRajasthan Urban Infrastructure Development ProjectRUSDPRajasthan Urban Sector Development ProjectRUSDPRajasthan Urban Sector Development ProjectRUSSocio-Economic SurveySGScheduled CasteSDMSub Divisional MagistrateSSSocio-Economic SurveySHGSelf Help GroupSJSRY	BPL	Below Poverty Line
DOIDepartment of InrígationDPEPDistrict Primary Education ProgramDPIPDistrict Rural Development AgencyEHEntitle HouseholdEMAPEnvironmental Management Action PlanEWSEconomically Weaker SectionGolGovernment of IndiaGoRGovernment of RajasthanIAYIndira Awas YojanaIPIndigenous PeoplesIRIncorne RestorationIRDPIntegrated Rural Development ProgramISAInitial Social AssessmentJBICJapan Bank for International CooperationLALand Acquisition ActLIGLower Income GroupMCMMillion Cubic MetersM&EMonitoring and EvaluationMLDMillion Liters per DayMSMild SteelNGONon-Government OrganizationPAFProject Affected ForoupPAHProject Affected PersonPDPProject Affected PersonPDPProject Affected PersonPDPProject Insplaced PersonPHEDPublic Health Engineering DepartmentPIUProject Insplaced PersonPHEDPublic Health Engineering NewRoWRight of WayR&Resettlement PlanROWRight of WayR&Resettlement PlanROWSub Divisional MagistrateSSSocio-Economic SurveySHGSelf Help GroupSJSRYSwara Jayanti Gramin Rojgar YojanaSTScheduled TribeUDD <td>CBO</td> <td></td>	CBO	
DPEPDistrict Primary Education ProgramDPIPDistrict Rural Development AgencyEHEntitle HouseholdEMAPEnvironmental Management Action PlanEWSEconomically Weaker SectionGolGovernment of IndiaGoRGovernment of RajasthanIAYIndira Awas YojanaIPIndigenous PeoplesIRIncome RestorationIRDPIntegrated Rural Development ProgramISAInitial Social AssessmentJBICJapan Bank for International CooperationLALand AcquisitionLGLower Income GroupMCMMillion Cubic MetersM&EMonitoring and EvaluationMLDMillion Cubic MetersMSMild SteelNGONon-Government OrganizationPAFProject Affected GroupPAHProject Affected FamilyPAGProject Affected PresonPDPProject Affected PresonPDPProject Affected PresonPDPProject Affected PresonPHEDPublic Health Engineering DepartmentPUUProject Management UnitPMUProject Management UnitPRIPanchayat Raj InstitutionRRResettlement and RehabilitationRVWRight of WayR&RResettlement and RehabilitationRUIDPRajasthan Urban Infrastructure Development ProjectRUSDIPRajasthan Urban Infrastructure Development ProjectRUSDIPRajasthan Urban Infrastructure Development Project <tr< td=""><td></td><td></td></tr<>		
DPIPDistrict Rural Development AgencyEHEntitle HouseholdEMAPEnvironmental Management Action PlanEWSEconomically Weaker SectionGolGovernment of IndiaGoRGovernment of RajasthanIAYIndira Awas YojanaIPIndigenous PeoplesIRIncome RestorationIRDPIntegrated Rural Development ProgramISAInitial Social AssessmentJBICJapan Bank for International CooperationLALand AcquisitionLAALand AcquisitionLGLower Income GroupMCMMillion Cubic MetersM&EMonitoring and EvaluationMLDMillion Liters per DayMSMild SteelNGONon-Government OrganizationPAFProject Affected FamilyPAGProject Affected HouseholdPAFProject Affected HouseholdPAFProject Management UnitPILDPublic Health Engineering DepartmentPUUProject Management UnitPRIPanchayat Raj InstitutionRPResettlement PlanRORRecord of RightsROWRight of WayR&RResettlement AgencySSSocio-Economic SurveySHGSelf Help GroupSSRYSwama Jayanti Gramin Rojgar YojanaSTScheduled TribeUDDUrban Development DepartmentUDDUrban Development Department		
EHEntitle HouseholdEMAPEnvironmental Management Action PlanEWSEconomically Weaker SectionGolGovernment of IndiaGoRGovernment of RajasthanIAYIndira Awas YojanaIPIndigenous PeoplesIRIncome RestorationIRDPIntegrated Rural Development ProgramISAInitial Social AssessmentJBICJapan Bank for International CooperationLALand Acquisition ActLIGLower Income GroupMCMMillion Cubic MetersM&EMonitoring and EvaluationMLDMillion Liters per DayMSMild SteelNGONon-Government OrganizationPAFProject Affected GroupPAHProject Affected PersonPDPProject Affected PersonPDPProject Affected PersonPDPProject Implementation UnitPMUProject Implementation UnitPRIPanchayat Raj InstitutionRPResettlement PlanRORRecord of RightsROWRight of WayR&RRestlement and RehabilitationRUIDPRajasthan Urban Infrastructure Development ProjectRUSDIPRajasthan Urban Sector Development ProjectRUSDIPRajasthan Urban Sector Development Investment ProgrammesScheduled CasteSDMSUMSub Divisional MagistrateSESSocio-Economic SurveySHGSelf Help GroupSJSRYSwara Jayanti Gramin Rojgar Yojana		
EMAPEnvironmental Management Action PlanEWSEconomically Weaker SectionGolGovernment of RajasthanIAYIndira Awas YojanaIPIndigenous PeoplesIRIncome RestorationIRDPIntegrated Rural Development ProgramISAInitial Social AssessmentJBICJapan Bank for International CooperationLALand AcquisitionLALand Acquisition ActLIGLower Income GroupMCMMillion Cubic MetersM&EMonitoring and EvaluationMLDMillion Cubic MetersM&EMonitoring and EvaluationPAFProject Affected FamilyPAFProject Affected FroupPAHProject Affected FroupPAHProject Affected PersonPDPProject Affected PersonPDPProject Affected PersonPHEDPublic Health Engineering DepartmentPIUProject Implementation UnitPMUProject MightsRORRecord of RightsROWRight of WayR&RResettlement PlanRORRecord of RightsROWRights Or WayR&RSocio-Economic SurveySHMSub Divisional MagistrateSESSocio-Economic SurveySHGSelf Help GroupSJSRYSwarma Jayanti Gramin Rojgar YojanaSTScheduled TribeUDDUrban Development DepartmentWTPWater Treatment Plant		, , ,
EWSEconomically Weaker SectionGolGovernment of IndiaGoRGovernment of RajasthanIAYIndira Awas YojanaIPIndigenous PeoplesIRIncome RestorationIRDPIntegrated Rural Development ProgramISAInitial Social AssessmentJBICJapan Bank for International CooperationLALand AcquisitionLALand Acquisition ActLIGLower Income GroupMCMMillion Cubic MetersM&EMonitoring and EvaluationMLDMillion Liters per DayMSMillio ReleNGONon-Government OrganizationPAFProject Affected FamilyPAGProject Affected FroupPAFProject Affected PersonPDPProject Affected PersonPDPProject Implementation UnitPNUProject Implementation UnitPNUProject Implementation UnitPMUProject Management UnitPRResettlement PlanRORRecord of RightsROWRight of WayR&RResettlement and RehabilitationRUIDPRajasthan Urban Infrastructure Development ProjectRUSDIPRajasthan Urban Sector Development ProjectRUSDIPRajasthan Urban Sector Development ProjectRUDDSub Divisional MagistrateSESSocio-Economic SurveySHGSelf Help GroupSJSRYSwarna Jayanti Gramin Rojgar YojanaSTScheduled TribeUDDUrb		
GolGovernment of IndiaGoRGovernment of RajasthanIAYIndira Awas YojanaIPIndigenous PeoplesIRIncome RestorationIRDPIntegrated Rural Development ProgramISAInitial Social AssessmentJBICJapan Bank for International CooperationLALand Acquisition ActLIGLower Income GroupMCMMillion Cubic MetersM&EMonitoring and EvaluationMLDMillion Liters per DayMSMillid SteelNGONon-Government OrganizationPAFProject Affected FamilyPAGProject Affected FamilyPAFProject Affected FamilyPAFProject Affected ForsonPDPProject Displaced PersonPHEDPublic Health Engineering DepartmentPIUProject Implementation UnitPMIPanchayat Raj InstitutionRPResettlement PlanRORRecord of RightsROWRight of WayR&RResettlement and RehabilitationRUIDPRajasthan Urban Infrastructure Development ProjectRUSDIPRajasthan Urban Sector Development ProjectRUSDIPRajasthan Urban MagistrateSESSocio-Economic SurveySHGSelf Help GroupSJSRYSwarma Jayanti Gramin Rojgar YojanaSTScheduled TribeWDUrban Development DepartmentWTPWater Treatment Plant		
GoRGovernment of RajasthanIAYIndira Awas YojanaIPIndigenous PeoplesIRIncome RestorationIRDPIntegrated Rural Development ProgramISAInitial Social AssessmentJBICJapan Bank for International CooperationLALand AcquisitionLALand AcquisitionLALand Acquisition ActLIGLower Income GroupMCMMillion Cubic MetersM&EMonitoring and EvaluationMLDMillion Liters per DayMSMillion Liters per DayMSMillion Edet CorpolePAFProject Affected FamilyPAGProject Affected FamilyPAGProject Affected PersonPDPProject Affected PersonPDPProject Displaced PersonPHEDPublic Health Engineering DepartmentPIUProject Management UnitPMUProject Management UnitPRResettlement PlanRORRecord of RightsROWRight of WayR&RResettlement and RehabilitationRUIDPRajasthan Urban Infrastructure Development ProjectRUSDIPRajasthan Urban Sector Development Investment ProgrammeSCScheduled CasteSDMSub Divisional MagistrateSESSocio-Economic SurveySHGSelf Help GroupSJSRYSwara Jayanti Gramin Rojgar YojanaSTScheduled TribeUDDUrban Development DepartmentWTPWater Treatment Pla		•
IAYIndira Awas YojanaIPIndigenous PeoplesIRIncome RestorationIRDPIntegrated Rural Development ProgramISAInitial Social AssessmentJBICJapan Bank for International CooperationLALand AcquisitionLAALand Acquisition ActLIGLower Income GroupMCMMillion Cubic MetersM&EMonitoring and EvaluationMLDMillion Liters per DayMSMild SteelNGONon-Government OrganizationPAFProject Affected FamilyPAGProject Affected PersonPDPProject Affected PersonPDPProject Implementation UnitPMUProject Maagement UnitPMUProject Magement UnitPRIPanchayat Raj InstitutionRPResettlement PlanROWRight of WayR&RResettlement and RehabilitationRUIDPRajasthan Urban Infrastructure Development ProjectRUSDIPRajasthan Urban Sector Development ProjectRUSDIPRajasthan Urban Sector Development ProjectRUSDIPRajasthan Urban Sector Development ProjectSCScheduled CasteSDMSub Divisional MagistrateSESSocio-Economic SurveySHGSelf Help GroupSJSRYSwarna Jayanti Gramin Rojgar YojanaSTScheduled TribeUDDUrban Development DepartmentWTPWater Treatment Plant		
IPIndigenous PeoplesIRIncome RestorationIRDPIntegrated Rural Development ProgramISAInitial Social AssessmentJBICJapan Bank for International CooperationLALand AcquisitionLALand Acquisition ActLIGLower Income GroupMCMMillion Cubic MetersM&EMonitoring and EvaluationMLDMillion Liters per DayMSMill SteelNGONon-Government OrganizationPAFProject Affected FamilyPAGProject Affected FamilyPAAProject Affected PersonPDPProject Affected PersonPDPProject Implementation UnitPMUProject Management UnitPMUProject Management UnitPRIPanchayat Raj InstitutionRPResettlement PlanRORRecord of RightsROWRight of WayR&RResettlement and RehabilitationRUDPRajasthan Urban Infrastructure Development ProjectRUSDIPRajasthan Urban Sector Development ProjectRUSDIPRajasthan Urban Sector Development ProgrammeSCScheduled CasteSDMSub Divisional MagistrateSESSocio-Economic SurveySHGSelf Help GroupSJSRYSwarna Jayanti Gramin Rojgar YojanaSTScheduled TribeUDDUrban Development DepartmentWTPWater Treatment Plant		•
IRIncome RestorationIRDPIntegrated Rural Development ProgramISAInitial Social AssessmentJBICJapan Bank for International CooperationLALand AcquisitionLALand Acquisition ActLIGLower Income GroupMCMMillion Cubic MetersM&EMonitoring and EvaluationMLDMillion Liters per DayMSMill SteelNGONon-Government OrganizationPAFProject Affected FamilyPAGProject Affected HouseholdPAPProject Affected PersonPDPProject Implementation UnitPMUProject Implementation UnitPMUProject Magnement UnitPMUProject Management UnitPRIPanchayat Raj InstitutionRPResettlement PlanRORRecord of RightsROWRight of WayR&RResettlement and RehabilitationRUIDPRajasthan Urban Sector Development ProjectRUSDIPSocia-Economic SurveySHGSelf Help GroupSJSRYSwarna Jayanti Gramin Rojgar YojanaSTScheduled TribeUDDUrban Development DepartmentWTPWater Treatment Plant		•
IRDPIntegrated Rural Development ProgramISAInitial Social AssessmentJBICJapan Bank for International CooperationLALand AcquisitionLAALand Acquisition ActLIGLower Income GroupMCMMillion Cubic MetersM&EMonitoring and EvaluationMLDMillion Liters per DayMSMild SteelNGONon-Government OrganizationPAFProject Affected FamilyPAGProject Affected GroupPAHProject Affected PersonPDPProject Displaced PersonPHEDPublic Health Engineering DepartmentPIUProject Implementation UnitPRIPanchayat Raj InstitutionRRRecord of RightsROWRight of WayR&RResettlement PlanROWSub Divisional MagistrateSESSocio-Economic SurveySHGSelf Help GroupSJSRYSwarna Jayanti Gramin Rojgar YojanaSTScheduled TribeUDDUrban Development DepartmentWTPWater Treatment Plant		
ISAInitial Social AssessmentJBICJapan Bank for International CooperationLALand AcquisitionLAALand Acquisition ActLIGLower Income GroupMCMMillion Cubic MetersM&EMonitoring and EvaluationMLDMillion Liters per DayMSMild SteelNGONon-Government OrganizationPAFProject Affected FamilyPAGProject Affected ForoupPAHProject Affected PersonPDPProject Ibsplaced PersonPHEDPublic Heath Engineering DepartmentPIUProject Maagement UnitPRIPanchayat Raj InstitutionRPResettlement PlanRORRecord of RightsROWRight of WayR&RResettlement and RehabilitationRUIDPRajasthan Urban Infrastructure Development ProjectRUSDIPRajasthan Urban Sector Development Investment ProgrammeSCScheduled CasteSDMSub Divisional MagistrateSESSocio-Economic SurveySHGSelf Help GroupSJSRYSwarra Jayanti Gramin Rojgar YojanaSTScheduled TribeUDDUrban Development DepartmentWTPWater		
JBICJapan Bank for International CooperationLALand AcquisitionLAALand Acquisition ActLIGLower Income GroupMCMMillion Cubic MetersM&EMonitoring and EvaluationMLDMillion Liters per DayMSMild SteelNGONon-Government OrganizationPAFProject Affected FamilyPAGProject Affected PersonPDPProject Affected PersonPHEDPublic Health Engineering DepartmentPIUProject Management UnitPRIPanchayat Raj InstitutionRPResettlement PlanRORRecord of RightsROWRight of WayR&RResettlement and RehabilitationRUIDPRajasthan Urban Infrastructure Development ProjectRUSDIPRajasthan Urban Sector Development ProjectRUSDIPSub Divisional MagistrateSESSocio-Economic SurveySHGSelf Help GroupSJSRYSwarna Jayanti Gramin Rojgar YojanaSTScheduled TribeUDDUrban Development DepartmentWTPWater Treatment Plant		
LALand AcquisitionLAALand Acquisition ActLIGLower Income GroupMCMMillion Cubic MetersM&EMonitoring and EvaluationMLDMillion Liters per DayMSMild SteelNGONon-Government OrganizationPAFProject Affected FamilyPAGProject Affected GroupPAHProject Affected PersonPDPProject Inplementation UnitPMUProject Implementation UnitPMUProject Implementation UnitPRIPanchayat Raj InstitutionRCRRecord of RightsROWRight of WayR&RResettlement and RehabilitationRUIDPRajasthan Urban Infrastructure Development ProjectRUSDIPRajasthan Urban Infrastructure Development ProjectRUSDIPRajasthan Urban Infrastructure Development ProjectRUSDIPRajasthan Urban Infrastructure Development ProjectRUSDIPRajasthan Urban Infrastructure Development ProjectRUSDIPScheduled CasteSDMSub Divisional MagistrateSESSocio-Economic SurveySHGSelf Help GroupSJSRYSwarma Jayanti Gramin Rojgar YojanaSTScheduled TribeUDDUrban Development DepartmentWTPWater Treatment Plant		
LAALand Acquisition ActLIGLower Income GroupMCMMillion Cubic MetersM&EMonitoring and EvaluationMLDMillion Liters per DayMSMild SteelNGONon-Government OrganizationPAFProject Affected FamilyPAGProject Affected GroupPAHProject Affected PersonPDPProject Displaced PersonPHEDPublic Health Engineering DepartmentPIUProject Implementation UnitPRIPanchayat Raj InstitutionRPResettlement PlanRORRecord of RightsROWRight of WayR&RResettlement and RehabilitationRUIDPRajasthan Urban Infrastructure Development ProjectRUSDIPRajasthan Urban Sector Development ProjectRUSDIPSub Divisional MagistrateSESSocio-Economic SurveySHGSelf Help GroupSJSRYSwarna Jayanti Gramin Rojgar YojanaSTScheduled TribeUDDUrban Development DepartmentWTPWater Treatment Plant		•
LIGLower Income GroupMCMMillion Cubic MetersM&EMonitoring and EvaluationMLDMillion Liters per DayMSMild SteelNGONon-Government OrganizationPAFProject Affected FamilyPAGProject Affected GroupPAHProject Affected HouseholdPAPProject Affected PersonPDPProject Implementation UnitPHEDPublic Health Engineering DepartmentPIUProject Implementation UnitPRIPanchayat Raj InstitutionRCRRecord of RightsROWRight of WayR&RResettlement PlanROWRajasthan Urban Infrastructure Development ProjectRUDPRajasthan Urban Sector Development ProjectRUSDIPRajasthan Urban Sector Development ProjectRUSDIPSocio-Economic SurveySHGSelf Help GroupSJSRYSwarna Jayanti Gramin Rojgar YojanaSTScheduled TribeUDDUrban Development DepartmentWTPWater Treatment Plant		
M&EMonitoring and EvaluationMLDMillion Liters per DayMSMild SteelNGONon-Government OrganizationPAFProject Affected FamilyPAGProject Affected GroupPAHProject Affected HouseholdPAPProject Affected PersonPDPProject Displaced PersonPHEDPublic Health Engineering DepartmentPIUProject Implementation UnitPMUProject Management UnitPRIPanchayat Raj InstitutionRPResettlement PlanRORRecord of RightsROWRight of WayR&RResettlement and RehabilitationRUIDPRajasthan Urban Infrastructure Development ProjectRUSDIPRajasthan Urban Sector Development ProjectSESSocio-Economic SurveySHGSelf Help GroupSJSRYSwarna Jayanti Gramin Rojgar YojanaSTScheduled TribeUDDUrban Development DepartmentWTPWater Treatment Plant	LIG	
MLDMillion Liters per DayMSMild SteelNGONon-Government OrganizationPAFProject Affected FamilyPAGProject Affected FamilyPAGProject Affected HouseholdPAHProject Affected PersonPDPProject Displaced PersonPHEDPublic Health Engineering DepartmentPIUProject Management UnitPMUProject Management UnitPRIPanchayat Raj InstitutionRPResettlement PlanRORRecord of RightsROWRight of WayR&RResettlement and RehabilitationRUIDPRajasthan Urban Infrastructure Development ProjectRUSDIPRajasthan Urban Sector Development ProjectRUSDIPRajasthan Urban Sector Development ProjectSDMSub Divisional MagistrateSESSocio-Economic SurveySHGSelf Help GroupSJSRYSwarna Jayanti Gramin Rojgar YojanaSTScheduled TribeUDDUrban Development DepartmentWTPWater Treatment Plant	MCM	Million Cubic Meters
MSMild SteelNGONon-Government OrganizationPAFProject Affected FamilyPAGProject Affected GroupPAHProject Affected GroupPAHProject Affected PersonPDPProject Displaced PersonPHEDPublic Health Engineering DepartmentPIUProject Implementation UnitPMUProject Management UnitPRIPachayat Raj InstitutionRPRescritlement PlanRORRecord of RightsROWRight of WayR&RResettlement and RehabilitationRUIDPRajasthan Urban Infrastructure Development ProjectRUSDIPRajasthan Urban Sector Development ProjectRUSDIPRajasthan Urban Sector Development ProgrammeSCScheduled CasteSDMSub Divisional MagistrateSESSocio-Economic SurveySHGSelf Help GroupSJSRYSwarna Jayanti Gramin Rojgar YojanaSTScheduled TribeUDDUrban Development DepartmentWTPWater Treatment Plant	M&E	Monitoring and Evaluation
NGONon-Government OrganizationPAFProject Affected FamilyPAGProject Affected GroupPAHProject Affected HouseholdPAPProject Affected PersonPDPProject Displaced PersonPHEDPublic Health Engineering DepartmentPIUProject Implementation UnitPMUProject Management UnitPRIPanchayat Raj InstitutionRPResettlement PlanRORRecord of RightsROWRight of WayR&RResettlement and RehabilitationRUIDPRajasthan Urban Infrastructure Development ProjectRUSDIPRajasthan Urban Sector Development ProjectRUSDIPSub Divisional MagistrateSESSocio-Economic SurveySHGSelf Help GroupSJSRYSwarna Jayanti Gramin Rojgar YojanaSTScheduled TribeUDDUrban Development DepartmentWTPWater Treatment Plant	MLD	Million Liters per Day
PAFProject Affected FamilyPAGProject Affected GroupPAHProject Affected HouseholdPAPProject Affected PersonPDPProject Displaced PersonPHEDPublic Health Engineering DepartmentPIUProject Implementation UnitPMUProject Management UnitPRIPanchayat Raj InstitutionRPResettlement PlanRORRecord of RightsROWRight of WayR&RResettlement and RehabilitationRUIDPRajasthan Urban Infrastructure Development ProjectRUSDIPRajasthan Urban Sector Development Investment ProgrammeSCScheduled CasteSDMSub Divisional MagistrateSESSocio-Economic SurveySHGSelf Help GroupSJSRYSwarna Jayanti Gramin Rojgar YojanaSTScheduled TribeUDDUrban Development DepartmentWTPWater Treatment Plant	MS	Mild Steel
PAGProject Affected GroupPAHProject Affected HouseholdPAPProject Affected PersonPDPProject Displaced PersonPHEDPublic Health Engineering DepartmentPIUProject Implementation UnitPMUProject Management UnitPRIPanchayat Raj InstitutionRPResettlement PlanROWRight of WayR&RResettlement and RehabilitationRUIDPRajasthan Urban Infrastructure Development ProjectRUSDIPRajasthan Urban Infrastructure Development ProgrammeSCScheduled CasteSDMSub Divisional MagistrateSESSocio-Economic SurveySHGSelf Help GroupSJSRYSwarna Jayanti Gramin Rojgar YojanaSTScheduled TribeUDDUrban Development DepartmentWTPWater Treatment Plant		
PAHProject Affected HouseholdPAPProject Affected PersonPDPProject Displaced PersonPHEDPublic Health Engineering DepartmentPIUProject Implementation UnitPMUProject Management UnitPRIPanchayat Raj InstitutionRPResettlement PlanRORRecord of RightsROWRight of WayR&RResettlement and RehabilitationRUIDPRajasthan Urban Infrastructure Development ProjectRUSDIPRajasthan Urban Sector Development Investment ProgrammeSCScheduled CasteSDMSub Divisional MagistrateSESSocio-Economic SurveySHGSelf Help GroupSJSRYSwarna Jayanti Gramin Rojgar YojanaSTScheduled TribeUDDUrban Development DepartmentWTPWater Treatment Plant		
PAPProject Affected PersonPDPProject Displaced PersonPHEDPublic Health Engineering DepartmentPIUProject Implementation UnitPMUProject Management UnitPRIPanchayat Raj InstitutionRPResettlement PlanRORRecord of RightsROWRight of WayR&RResettlement and RehabilitationRUIDPRajasthan Urban Infrastructure Development ProjectRUSDIPRajasthan Urban Sector Development Investment ProgrammeSCScheduled CasteSDMSub Divisional MagistrateSESSocio-Economic SurveySHGSelf Help GroupSJSRYSwarna Jayanti Gramin Rojgar YojanaSTScheduled TribeUDDUrban Development DepartmentWTPWater Treatment Plant		
PDPProject Displaced PersonPHEDPublic Health Engineering DepartmentPIUProject Implementation UnitPMUProject Management UnitPRIPanchayat Raj InstitutionRPResettlement PlanRORRecord of RightsROWRight of WayR&RResettlement and RehabilitationRUIDPRajasthan Urban Infrastructure Development ProjectRUSDIPRajasthan Urban Sector Development Investment ProgrammeSCScheduled CasteSDMSub Divisional MagistrateSESSocio-Economic SurveySHGSelf Help GroupSJSRYSwarna Jayanti Gramin Rojgar YojanaSTScheduled TribeUDDUrban Development DepartmentWTPWater Treatment Plant		
PHEDPublic Health Engineering DepartmentPIUProject Implementation UnitPMUProject Management UnitPRIPanchayat Raj InstitutionRPResettlement PlanRORRecord of RightsROWRight of WayR&RResettlement and RehabilitationRUIDPRajasthan Urban Infrastructure Development ProjectRUSDIPRajasthan Urban Sector Development Investment ProgrammeSCScheduled CasteSDMSub Divisional MagistrateSESSocio-Economic SurveySHGSelf Help GroupSJSRYSwarna Jayanti Gramin Rojgar YojanaSTScheduled TribeUDDUrban Development DepartmentWTPWater Treatment Plant		•
PIUProject Implementation UnitPMUProject Management UnitPRIPanchayat Raj InstitutionRPResettlement PlanRORRecord of RightsROWRight of WayR&RResettlement and RehabilitationRUIDPRajasthan Urban Infrastructure Development ProjectRUSDIPRajasthan Urban Sector Development Investment ProgrammeSCScheduled CasteSDMSub Divisional MagistrateSESSocio-Economic SurveySHGSelf Help GroupSJSRYSwarna Jayanti Gramin Rojgar YojanaSTScheduled TribeUDDUrban Development DepartmentWTPWater Treatment Plant		
PMUProject Management UnitPRIPanchayat Raj InstitutionRPResettlement PlanRORRecord of RightsROWRight of WayR&RResettlement and RehabilitationRUIDPRajasthan Urban Infrastructure Development ProjectRUSDIPRajasthan Urban Sector Development Investment ProgrammeSCScheduled CasteSDMSub Divisional MagistrateSESSocio-Economic SurveySHGSelf Help GroupSJSRYSwarna Jayanti Gramin Rojgar YojanaSTScheduled TribeUDDUrban Development DepartmentWTPWater Treatment Plant		
PRIPanchayat Raj InstitutionRPResettlement PlanRORRecord of RightsROWRight of WayR&RResettlement and RehabilitationRUIDPRajasthan Urban Infrastructure Development ProjectRUSDIPRajasthan Urban Sector Development Investment ProgrammeSCScheduled CasteSDMSub Divisional MagistrateSESSocio-Economic SurveySHGSelf Help GroupSJSRYSwarna Jayanti Gramin Rojgar YojanaSTScheduled TribeUDDUrban Development DepartmentWTPWater Treatment Plant		•
RPResettlement PlanRORRecord of RightsROWRight of WayR&RResettlement and RehabilitationRUIDPRajasthan Urban Infrastructure Development ProjectRUSDIPRajasthan Urban Sector Development Investment ProgrammeSCScheduled CasteSDMSub Divisional MagistrateSESSocio-Economic SurveySHGSelf Help GroupSJSRYSwarna Jayanti Gramin Rojgar YojanaSTScheduled TribeUDDUrban Development DepartmentWTPWater Treatment Plant		
RORRecord of RightsROWRight of WayR&RResettlement and RehabilitationRUIDPRajasthan Urban Infrastructure Development ProjectRUSDIPRajasthan Urban Sector Development Investment ProgrammeSCScheduled CasteSDMSub Divisional MagistrateSESSocio-Economic SurveySHGSelf Help GroupSJSRYSwarna Jayanti Gramin Rojgar YojanaSTScheduled TribeUDDUrban Development DepartmentWTPWater Treatment Plant		
ROWRight of WayR&RResettlement and RehabilitationRUIDPRajasthan Urban Infrastructure Development ProjectRUSDIPRajasthan Urban Sector Development Investment ProgrammeSCScheduled CasteSDMSub Divisional MagistrateSESSocio-Economic SurveySHGSelf Help GroupSJSRYSwarna Jayanti Gramin Rojgar YojanaSTScheduled TribeUDDUrban Development DepartmentWTPWater Treatment Plant		
R&RResettlement and RehabilitationRUIDPRajasthan Urban Infrastructure Development ProjectRUSDIPRajasthan Urban Sector Development Investment ProgrammeSCScheduled CasteSDMSub Divisional MagistrateSESSocio-Economic SurveySHGSelf Help GroupSJSRYSwarna Jayanti Gramin Rojgar YojanaSTScheduled TribeUDDUrban Development DepartmentWTPWater Treatment Plant		•
RUIDPRajasthan Urban Infrastructure Development ProjectRUSDIPRajasthan Urban Sector Development Investment ProgrammeSCScheduled CasteSDMSub Divisional MagistrateSESSocio-Economic SurveySHGSelf Help GroupSJSRYSwarna Jayanti Gramin Rojgar YojanaSTScheduled TribeUDDUrban Development DepartmentWTPWater Treatment Plant		
RUSDIPRajasthan Urban Sector Development Investment ProgrammeSCScheduled CasteSDMSub Divisional MagistrateSESSocio-Economic SurveySHGSelf Help GroupSJSRYSwarna Jayanti Gramin Rojgar YojanaSTScheduled TribeUDDUrban Development DepartmentWTPWater Treatment Plant		
SCScheduled CasteSDMSub Divisional MagistrateSESSocio-Economic SurveySHGSelf Help GroupSJSRYSwarna Jayanti Gramin Rojgar YojanaSTScheduled TribeUDDUrban Development DepartmentWTPWater Treatment Plant		
SESSocio-Economic SurveySHGSelf Help GroupSJSRYSwarna Jayanti Gramin Rojgar YojanaSTScheduled TribeUDDUrban Development DepartmentWTPWater Treatment Plant	SC	
SHGSelf Help GroupSJSRYSwarna Jayanti Gramin Rojgar YojanaSTScheduled TribeUDDUrban Development DepartmentWTPWater Treatment Plant	SDM	Sub Divisional Magistrate
SJSRYSwarna Jayanti Gramin Rojgar YojanaSTScheduled TribeUDDUrban Development DepartmentWTPWater Treatment Plant	SES	Socio-Economic Survey
STScheduled TribeUDDUrban Development DepartmentWTPWater Treatment Plant	SHG	
UDD Urban Development Department WTP Water Treatment Plant		, ,, ,,
WTP Water Treatment Plant		
SC Supervision Consultant		
	SC	Supervision Consultant

SHORT RESETTLEMENT PLAN

A. Scope of Land Acquisition and Resettlement

1. The Investment Program will optimize social and economic development in 15 selected towns¹ in Rajasthan through investments in urban infrastructure (water supply, sewerage and sanitation, solid waste management, urban drainage, and urban transport and roads), social infrastructure, and infrastructure support to cultural heritage. The Program will also provide policy reforms to strengthen urban governance, management, and support for urban infrastructure and services.² This short resettlement plan (RP) has been prepared for the waste water sub-project in Alwar.

2. The infrastructure will extend throughout many parts of the town, This will lead to a new Sewage Treatment Plant (STP), to be built on 20 ha of government land opposite Agyara Dam and a outfall sewer. The location of sub-project components is provided in Map1.

3. Sub-project design minimized land acquisition and resettlement impacts. As indicated above there are two main elements: a new STP to treat sewage to Indian legal standards and the out fall will be laid along the road from existing outfall at bye pass road at Tulara village to Hanuman Chowraha to Bagad Ka Tiraha to STP sight an Alwar-Bharatpur Highway. The size of out fall would be 800 mm a starting 1000mm, and 1100 mm and 1200mm. Total length of the outfall will be 18050 meter out of which 1500 meter near Hanuman Chowraha will be laid by trench less method. Along with outfall and STP of 20 mld will be connected over the proposed of 31.5 ha. This STP will be WSP type consisting of two equal sized Facultative Pond followed by three equal oxidation pond along with pre-treatment unit. Appendix 1 shows each sub-project component and expected resettlement impacts. While the construction of secondary and lateral sewers will not require permanent land acquisition as it will be undertaken within RoWs, due to limited RoWs, it can cause temporary disruptions.

B. Socio-Economic Background

4. To estimate the temporary impacts initially a series of transect walks were conducted; this was followed by a 100 percent census and a socio-economic survey conducted in the areas, where the works are to be done. This was conducted with the help of a predesigned tool (Appendix 2). The Census was conducted using a two page questionnaire with a battery of questions to address:

- Name of respondent
- Daily Income from the affected structure
- Whether or not belongs to the under privileged / marginal class
- Details of the Construction Package with Address and Chainage
- Whether location is in urban, peri-urban or rural area
- Type of loss : viz. Residential, Commercial, Kiosks etc
- Whether the occupant of the structure is a squatter
- Address of the structure
- Whether the affected occupant holds a legal paper for occupancy
- Whether the occupant has Ration Card & enlisted in Voter's list
- Description of the affected structure and its present use

¹ Particularly district headquarters and towns with significant tourism potential.

² The assistance will be based on the State-level framework for urban reforms, and institutional and governance reforms recommended by the Government of India through the Jawaharlal Nehru National Urban Renewal Mission and Urban Infrastructure Development Scheme for Small and Medium Towns.

- Description of the affected structure within the RoW
- Parallel Distance of the affected structure along the RoW
- Perpendicular Distance of the affected structure from the Centre line and
- Type of construction of the structure for Roof, Walls, Floor & boundary

5. A Socio-economic Survey on 20% of the occupants of the affected structures was conducted as per the requirements after the completion of Census survey in the stretches of impact of the proposed construction package. This was done with the aid of a structured close ended (for ease of information processing) battery of questions targeted to elicit responses on cardinal socio-economic enquiries:

- Name of the Head of the Household (HH)
- Name of Respondent
- Relationship of the respondent with the HH
- Details of the family type eg. Nuclear, Joint or Extended
- Social class & caste of the family eg. ST, SC, OBC or higher caste
- Details of the family members with corresponding details :
 - Name of each of the family members
 - Age of each of the family members
 - Relationship with the HH
 - Sex of each of the family members
 - Marital status of each of the family members
 - o Attained Educational levels of each of the family members
 - o Any particular skill of each of the family members
 - o Main or marginal nature of work & general work of family members
- Nature of business of Name) of each of the family members
- Source of Annual Income of the Household
- Type of Use of affected structure
- · Details of nature of business carried out from the affected structure
- Assets of the Household in terms of movable & immovable property
- Standard of living in terms of expenses on essentials and
- Indebtedness of the Family

6. As the project will not acquire any private land, social Impacts are confined to movable structures placed on RoW. Affected mobile vendors will be assisted in moving temporarily to the other side of the road and re-establish their structures as soon as construction is over. Where moving is not required, access will be ensured by the contractor. The construction period is estimated to be 14 days per section of work and all the affected business establishments and vendors will be given 14 days of income loss as per the policy framework and entitlements for the Program. To assess the temporary social impacts from an estimated 18.5 Km of sewerage network (outfall) sub-project, a census survey was conducted in the city including high, medium and low density areas, where proposed work is to be done. This was followed by a sample socio-economic survey of 20 percent of the APs. The scope of land acquisition and resettlement impacts is presented in the Table 1

Impact	
Permanent Land Acquisition (ha)	0
Temporary Land Acquisition (ha)	0
Affected Households (AHs)	15
Titled AHs	1
Non-titled AHs	14
Female AH	0
IP/STAH	0
BPL AH	0
Affected Trees/Crops	0
Affected Common Structures	0
Average Family Size	8.8
Average Household Income (per month)	3180
Income Sources Affected	Mostly Kiosks of
	various types

Table 1: Summary of Resettlement Impacts

Source: * Census and Socio-Economic Data 2008

7. The details of the social-economic profile of the APs under this sub-project are mentioned below. None of the 15 Affected Persons is from ST community. Most of them stay in nuclear family. Of all the APs 83 percent have ration card and 75 percent are enrolled in voter list; majority (92 percent) of them are squatters and having small business establishments. All APs have semi-permanent /temporary structures.

Literacy- Literacy, being an important indicator of social development, affects the demographic characteristics and participation..

Economy- Data on employment show that the APs are running their small business, (cigarette shop, grocer's shop, etc). Average monthly income of the families is Rs.3180 per month.

The detail socio-economic data is presented in Appendix 3 (Table 1.1- Table 1.4).

C. Policy Framework and Entitlements

8. The policy framework and entitlements for the program are based on national laws: *The Land Acquisition Act*, 1894 (LAA, amended in 1984), and the National Resettlement and Rehabilitation Policy, 2007 (NRRP); ADB's *Policy on Involuntary Resettlement*, 1995; and the agreed Resettlement Framework (RF). Based on these, the following core involuntary resettlement principles applicable are:

- (i) land acquisition, and other involuntary resettlement impacts will be avoided or minimized exploring all viable alternative sub-project designs;
- (ii) where unavoidable, time-bound RPs will be prepared and affected persons (APs) will be assisted in improving or at least regaining their pre-program standard of living;
- (iii) consultation with APs on compensation, disclosure of resettlement information to APs, and participation of APs in planning and implementing sub-projects will be ensured;
- (iv) vulnerable groups will be provided special assistance³;

³ Including poor households, households headed by women, the elderly, the disabled and scheduled tribes considered vulnerable based on the agreed Indigenous Peoples Development Framework (IPDF).

- (v) payment of compensation to APs including non-titled persons (e.g., informal dwellers/squatters, and encroachers) for acquired assets at replacement rates;
- (vi) payment of compensation and resettlement assistance prior to the contractor taking physical acquisition of the land and prior to the commencement of any construction activities;
- (vii) provision of income restoration and rehabilitation; and
- (viii) establishment of appropriate grievance redress mechanisms.

9. Policy framework and entitlements are further discussed in Appendix 4. The entitlement matrix⁴ for the sub-project based on the above policies and Section D of this RP are in Table 2.

⁴ While no impacts are noted on common resources, such row is included in the entitlement matrix as there is a probability of impacts on common resources should alignments change after detailed design.

Table 2: Entitlement Matrix

SI. No.	Type of Loss	Application	Definition of Entitled Person	Compensation Policy	Implementation Issues	Responsible Agency			
1	Temporary disruption of livelihood		Legal titleholders, non-titled APs	 (i) 30 days advance notice regarding construction activities, including duration and type of disruption. (ii) Contractor⁵'s actions to ensure there is no income⁶/access loss consistent with the IEE.⁷ (iii) Assistance to mobile vendors/hawkers to temporarily shift for continued economic activity⁸ (iv) For construction activities involving unavoidable livelihood disruption, compensation for lost income or a transitional allowance for the period of disruption whichever is greater. 	alternative temporary sites to continue economic	Valuation Committee will determine income lost. Contractors will perform actions to minimize income/access loss.			
2	Any other loss not identified	-	-	 (i) Unanticipated involuntary impacts will be documented and mitigated based on the principles of the Resettlement Framework (RF). 		NGO will ascertain the nature and extent of such loss. IPMU will finalize the entitlements in line with the RF.			

As mentioned in Clause 93.1 of Section VIII: Particular Condition of Contract of Bid Document 5

⁶ Minimum wage in Rajasthan is Rs.73 per day

⁷ This includes: leaving spaces for access between mounds of soil, providing walkways and metal sheets to maintain access across trenches for people and vehicles where required, increased workforces to finish work in areas with impacts on access, timing of works to reduce disruption during business hours, phased construction schedule and working one segment at a time and one side of the road at a time. For example assistance to shift to the other side of the road where there is no construction.

⁸

D. Consultation, Information Dissemination, Disclosure, and Grievance Redress

10. The RP was prepared in consultation with stakeholders. Meetings and individual interviews were held involving stakeholders, particularly potentially temporarily affected persons;, census, survey and transect walks and interviews were conducted to determine the potential impacts of sub-project construction to prepare the sample sub-project RP. Following the model developed for the MFF, a town-wide stakeholder consultation workshop was conducted which provided an overview of the Program and sub-projects to be undertaken in Alwar; and discussed the Government and ADB's resettlement policies and potential resettlement impacts of the sub-projects in Alwar. During the workshop, Hindi version of the RF was provided to ensure stakeholders understood the objectives, policy principles and procedures for any land acquisition, compensation and other assistance measures for any AP. During consultations, key issues raised were: (i) participants expressed satisfaction that there was a sub-project taking care of their needs which they have waited for 25-30 years; (ii) they are not hesitant to move or shift if necessary to accommodate the work; (iii) they are willing to provide labor for the sub-project; and (iv) they raised that it is important to repair the roads after sub-project construction. Consultation records are in Appendix 5.

11. Information continues to be disseminated to APs and beneficiaries through various media. English and Hindi versions of the RP & RF have already been placed in the Urban Local Body (ULB) office and APs have accesses to RPs. The NGO engaged to implement the RP will continue consultations, information dissemination, and disclosure. A strategy for continued consultations and participation is in the RF. The RP is available in the ULB office, Investment Program Project Management Unit and Implementation Unit (IPMU and IPIU) offices, and the town library. The finalized RP will also be disclosed in ADB's website, the State Government website, the local government website, and the IPMU and IPIU websites. ADB review and approval of the RP is required prior to award of civil works contracts; and compensation/assistance of APs is required prior to commencement of civil works. Consultation and disclosure activities to be followed are in Appendix 6.

Grievances of APs will first be brought to the attention of the implementing NGO or 12. Social Development Specialist (SDS). Grievances not redressed by the NGO or SDS will be brought to the City Level Committees (CLC) set up to monitor project implementation in each town. The CLC, acting as a grievance redress committee (GRC) is chaired by the District Collector with representatives from the ULB, state government agencies, IPIU, community-based organizations (CBOs) and NGOs. As GRC, the CLC will meet every month. The GRC will determine the merit of each grievance, and resolve grievances within a month of receiving the complaint, failing which the grievance will be addressed by the interministerial Empowered Committee (EC). The Committee will be chaired by the Minister of Urban Development and Local Self Government Department (LSGD), and members will include Ministers, Directors and/or representatives of other relevant Government Ministries and Departments. Further grievances will be referred by APs to the appropriate courts of law. The IPIU will keep records of all grievances received including: contact details of complainant, date that the complaint was received, nature of grievance, agreed corrective actions and the date these were effected, and final outcome. The grievance redress process is shown in Figure 1.

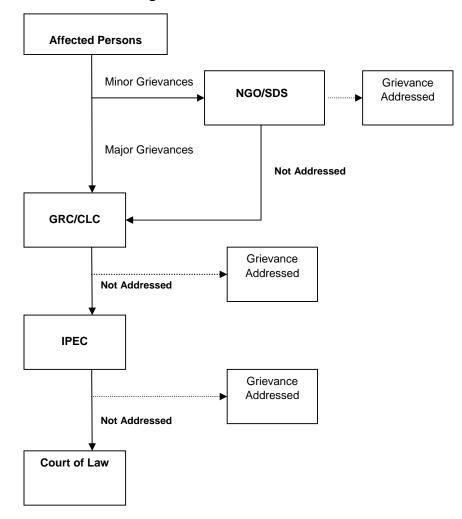


Figure 1: Grievance Redress Process

All costs involved in resolving the complaints will be borne by the IPMU. The GRCs will continue to function throughout the project duration.

E. Compensation and Income Restoration

13. APs will be provided 30 days advance notice to ensure no or minimal disruption in livelihood. If required, they will also be assisted to temporarily shift for continued economic activity. For example they will be assisted to shift to the other side of the road where there is no construction. Ensuring there is no income or access loss during sub-project construction is the responsibility of contractors. Consistent with the initial environmental examination, contractors will ensure: leaving spaces for access between mounds of soil, providing walkways and metal sheets to maintain access across trenches for people and vehicles where required, increased workforces to finish work in areas with impacts on access, timing of works to reduce disruption during business hours, phased construction schedule and working one segment at a time and one side of the road at a time.

14. Should construction activities result in unavoidable livelihood disruption, compensation for lost income or a transitional allowance for the period of disruption whichever is greater will be provided. Vulnerable APs will be given priority in project construction employment.

15. Compensation and assistance to APs must be made prior to possession of land/assets and prior to the award of civil works contracts.

F. Institutional Framework, Resettlement Costs, and Implementation Schedule

16. The LSGD is the Executing Agency (EA) responsible for overall technical supervision and execution of all sub-projects funded under the Program. The Implementing Agency (IA) is the Project Management Unit of the ongoing RUIDP, which has been expanded and assigned as the IPMU, to coordinate construction of subprojects and ensure consistency across the towns. The EC provides LSGD with central policy guidance and coordination. The IPMU is assisted by: Investment Program Management Consultants (IPMC) who manages the Program and assure technical quality of the design and construction; and Design and Supervision Consultants (DSC), who are designing the infrastructure, managing the tendering of Contractors, and supervising construction.

17. IPIUs have already been established in the project towns to manage implementation of subprojects in their area. CLCs will monitor sub-project implementation in each town. They will appoint Construction Contractors (CC) to build elements of the infrastructure in a particular town (supervised by DSC). Once the infrastructure begins to operate, responsibility will be transferred to the appropriate state or local Government Agency (GA), who will be given training, support and financial assistance through the Program where necessary to enable them to fulfill their responsibilities. They will employ local Operations and Maintenance Contractors (OMC) to maintain and repair the infrastructure as required.

18. Resettlement issues are coordinated by a Social Development Specialist (IPMU SDS) within the IPMU, who ensures that all sub-projects comply with involuntary resettlement safeguards. A Resettlement Specialist (RS) who is part of the IPMC team assists the SDS. SDS, as part of the DSC, have been appointed to work with each IPIU to update the RP in the detailed design stage, and to prepare RPs for new subprojects, where required to comply with Government and ADB policies. NGO is appointed to implement RPs. The responsible agencies, resettlement costs, and implementation schedules are provided in Tables 3, 4, and 5, respectively.

Table 3: Institutional Roles and Responsibilities

Activities	Agency Responsible
Sub-project Initiation Stage	•
Finalization of sites/alignments for sub-projects	IPMU
Disclosure of proposed land acquisition and sub-project details by issuing Public Notice	IPMU
Meetings at community/household level with APs of land/property	NGO
Formation of Valuation Committees	IPMU
RP Preparation Stage	
Conducting Census of all APs	IPMU/IPIU/NGO
Conducting FGDs/meetings/workshops during SIA surveys	IPIU/NGO
Computation of replacement values of land/properties proposed for acquisition and for	VC/IPIU
associated assets	
Categorization of APs for finalizing entitlements	IPIU/IPMU
Formulating compensation and rehabilitation measures	IPIU/IPMU
Conducting discussions/meetings/workshops with all APs and other stakeholders	IPIU/NGO
Fixing compensation for land/property with titleholders	VC/IPMU
Finalizing entitlements and rehabilitation packages	IPIU/IPMU
Disclosure of final entitlements and rehabilitation packages	IPIU/NGO
Approval of RP	IPMU/ADB
Sale Deed execution and payment	IPMU
Taking possession of land	
RP Implementation Stage	
Implementation of proposed rehabilitation measures	NGO/SDS
Consultations with APs during rehabilitation activities	NGO/SDS
Grievances redressal	NGO/SDS/GRC
Internal monitoring	IPIU
External monitoring	External Agency
AP=affected person, VC=Valuation Committee, FGD=focus group discussions, GRC	

Committee, NGO = nongovernmental organization, IPMU = investment program management unit, IPIU = investment program implementation unit, SDS = Social Development Specialist, RP=resettlement plan, SIA=social impact assessment.

19. As mentioned earlier a Census survey of 100% affected structures was conducted from each of the stretches under impact on business and vendor population for computation of Resettlement Costs. Thus the total cost of Resettlement computed is:

Table 4: Summary of Resettlement Costs

Srl.	Item	Unit	Census	Rate	Cost.	
				Rs.		
1.	Relocation & Transfer					
	Shifting assistance	Once	15	200	3000	
	Loss of Income Livelihood	14	15	106	22260	
		Days				
	Sub Total Item 1				25260	
2	Administrative & Implementation costs					
	Implementing NGO covering NGO engagement, cost of census	l	Lump Sum			
	and survey of APs and inventory of assets, cost of information					
	and consultations, training and monitoring (including evaluation					
	by independent agency), and rental of office space and required					
	physical facilities and materials.					
3	Contingencies	l	Lump Sum			
	Price (5%) of Project Cost				6263	
	Physical (20%) for unanticipated impacts such as temporary				25052	
	impacts on structures or temporary loss of land					
	Total				156575	

Months Activity 1 2 9 11 12 13 14 15 16 17 18 3 4 5 6 7 8 10 Appointment of NGOs i. ٠ Briefing of the CLC on GRC ii. ٠ functions Census and socio-economic iii. ٠ ٠ surveys (issuance of i.d. cards)* Consultations and disclosure iv. ٠ ٠ ٠ ٠ ٠ ٠ ٠ ٠ ٠ ٠ ٠ ٠ ٠ ٠ ٠ ٠ ٠ v. Confirmation of government ٠ ٠ land to be used and transfer from other departments RP updating** vi. ٠ ٠ RP review and approval vii ٠ (IPMU and ADB)*** Issue notice to APs viii. ٠ ix Compensation and ٠ ٠ ٠ resettlement assistance Relocation as required х. ٠ ٠ ٠ xi. Skills training as required ٠ ٠ ٠ Takeover possession of xii. ٠ ٠ ٠ acquired property xiii. Internal monitoring ٠ ٠ ٠ ٠ ٠ ٠ ٠ ٠ ٠ ٠ ٠ ٠ ٠ ٠ ٠ Handover land to contractors xiv. ٠ Start of civil works xv. ٠ xvi. External monitoring ٠ ٠ xvii. Rehabilitation of temporarily Immediately after occupied lands construction

Table 5: Schedule of Resettlement Implementation

* The census will be the cut-off date for non-titled APs. For titled APs, the cut-off date is the date of notification.

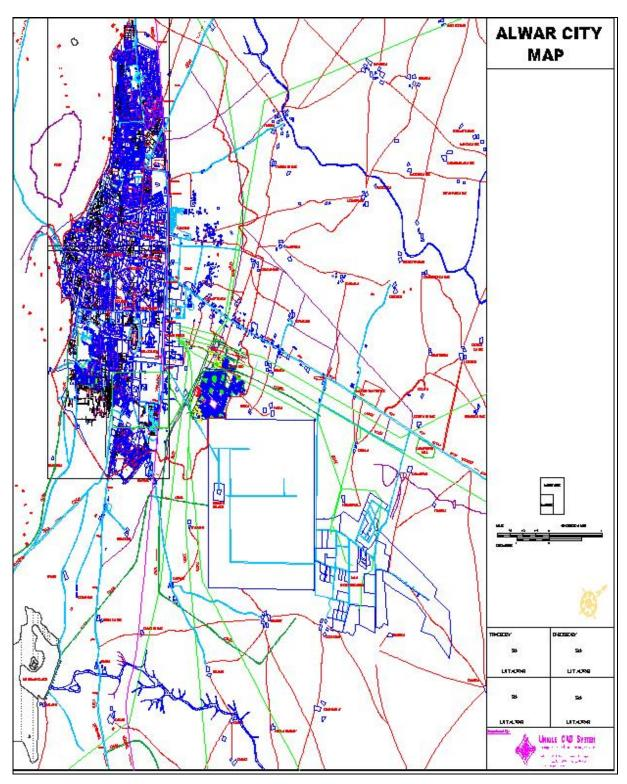
** The RP will be updated based on final detailed design and AP census and surveys.

*** Endorsement and disclosure of finalized RPs consistent with the RF to be undertaken.

G. Monitoring and Evaluation

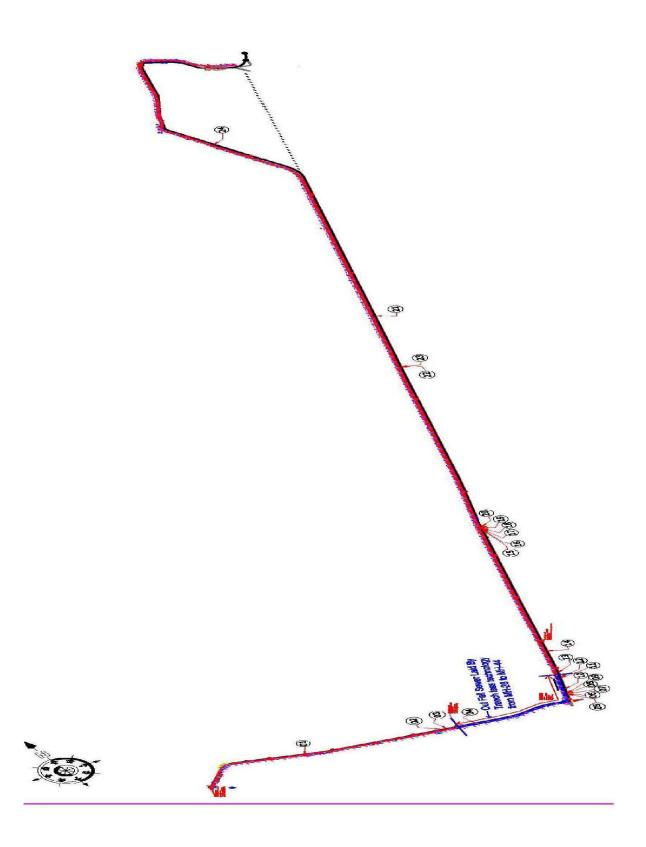
20. RP implementation will be closely monitored to provide the IPMU with an effective basis for assessing resettlement progress and identifying potential difficulties and problems. Internal monitoring will be undertaken by the IPIU with assistance from the IPMU. Internal monitoring will involve: (i) administrative monitoring to ensure that implementation is on schedule and problems are dealt with on a timely basis; (ii) socio-economic monitoring during and after any resettlement impact utilizing baseline information established through the socio-economic survey of APs undertaken during project sub-preparation, and (iii) overall monitoring to assess AP status. Job charts will be given to the SDS. The job charts will indicate the targets to be achieved during the month. Monthly progress report will be prepared and submitted to the IPMU, reporting actual achievements against the targets fixed in their respective job charts and reasons for shortfalls, if any. The IPIU will be responsible for managing and maintaining AP databases, documenting results of AP census, and verifying asset and socio-economic survey data which will be used as the baseline for assessing RP implementation impacts. The EA will appoint an independent agency to undertake external monitoring to document: (i) restoration of income levels; (ii) changes and shifts in occupation pattern; (iii) changes in AP type of housing; (iv) assessment of APs access to amenities, such as water, electricity, and transportation; and (v) performance of NGO, IPIU, and IPMU in resettlement implementation. The independent agency will monitor sub-projects twice a year and submit reports directly to the EA (IPMU). The EA will submit all external monitoring reports to ADB for review. Further details are in the RF.

Map 1



Map of Proposed Sewerage Network in Alwar





Components and Resettlement Impacts

Component	Impact
Sewage Treatment Plant (STP), to be built on 20 ha of government land opposite Agyara Dam	No impact as on vacant government land
Laying of outfall sewer	Within RoW of vacant government land, Temporary impact
Laying of outfall sewer with trench less method	No impact

Appendix 2

Census of Affected Persons and Socio-Economic Survey

	f the Field Supervisor	Date:	/ /2004
Name of	f the Investigator	Time: Fr	То
Schedule	e No.		
1.0	सामान्य जानकारी		
1.1 ⁱ	पैकेज (नाम)	:	
		Start	End
1.3	(1) जिला	:	
	(2) <u>ब्ल्ज्ञॅक/ ख्ज्ञण्ड/ पाक्त्रयत्</u> समिति	:	
	(3) गाँव	:	
	(4) करबा / शहर	:	
1.4	स्थिति (लोकेशन)		
	1 ग्रामीण 2 अर्द्व शहरी	3 शहरी	
-			
1.5	हानि का प्रकारः		
-	1 आवासीय		
	2 व्यावसायिक		
	3 आवासीय व व्यावसायिक		
	4 कियोस्क / खोखा लकड़ी आ	दि का	
	5 कृषि ⁄ खेतीहर भूमि		
Ī	6 अन्य (कृपया लिखें)		
1.6	प्रभावित ढांचा क्या उपवेशी (स्कैवेटर) इं	हैं ? (1) हां (2)	नहीं
2.0	ढाँचे का विवरण		
2.1	ढाँचे का क्रमांक ः		
2.2	ढाँचे का पता ः –––––		
2.3	ढाँचे के परिवारों का विवरणः		
2.4	क्या आपके पास ढाँचे / कृषि भूमि के	कानूनी कागजात	(जमाबंदी की नकल⁄किसान
٦	पास बुक) हैं।		
	(1) हाँ (2) नहीं		
3.0	नामांकन		
3.1	क्या आपके पास राशन कार्ड है ?		
	1. हां 2. नहीं		
3.2	यदि हां, प्रश्न 3.1 में है तो कितने वर्ष	से (केवल वर्षो में f	लेखें) 🔄 🗌
		?	

4											
5											
कोडः	4.1										
1	आवास				6		ढांचा व प्लॉट				
2	व्यावसायिक				7		चार दीवारी				
3	आवासीय एवं	व्यावसारि	ोक		8		रुफ सैड (व	नेवल छ	न्त के ढका	हुआ)	
4	खाली प्लाट				9		कंटीले तारों	से घि	रा हुआ		
5	कृषि भूमि				10		घर बारी				
					11		अन्य (लिखें)				
कोड	4.2										
1	स्थायी	2 3	र्ह्रस्थायी		3	3	अस्थायी				
कोड	4.3							_]			
1	आवासीय		4	का	र्यालय			7	फार्म हाउ	स	
2	व्यवसायिक		5	बाड्	डा (पश्	शु घर)	8	अन्य (लिज	खें)	
3	आवासीय एवं व्य	वसायिक	6	कृषि	षे भूमि	Ì					
कोड	4.4 – ढाँचे का र	माप	•								
1.	सड़क के समार	न्तर दूरी	(चौड़ाई)				(मीटर में)				
2.	सड़क के लम्ब	वत दूरी	लम्बाई)				(मीटर में)				
3.	सड़के के मध्य	से दूरी (बाएं)				(मीटर में)				
		•••	दाएं)				(मीटर में)			+	1
4.5	निर्माण के प्रका	रि					. ,				
	-			छत		-					
1	आर.सी.सी. / आर.बी.स				3		रकी पट्टी से				
2	एस्वेस्टस/टिन/जिंव	চ			4	ডন্দ	ζ				
1	मिट्टी			दीवार	3	ருசா	र से बनी				_
2	।मट्टा ईट से बनी						(लिखें)				
-	X C C C C C C C C C C			দৰ্গ	4	5, 9	(,,,,,)				
1	मिट्टी				3	कंक	रीट				_
2	पत्थर				4	अन्य	(लिखें)				
			चा	र दीव	ारी						
1	कंटीला तार				3		र से बनी				
2	ईट से बनी				4	पत्था	र / ईट से अस्थ	ायी			

4.1 4.2 4.3 ढाँचे का प्रकार आर.ओ.डब्ल्यू में ढाँचे का प्रकार वर्तमान उपयोग कं.सं. 1 2 3 4

(1) हाँ (2) नहीं 4.0 <u>आर.ओ.डब्लू. में ढाँचे का विवरण</u>

HOUSEHOLD SCHEDULE FOR SOCIO-ECONOMIC DATA UPDATION SURVEY

- 1.0 परिवार का विवरण :
- 1.1 परिवार के मुखिया का नाम : -----

1.2 उत्तरदाता का नाम :

1.3 उत्तरदाता का परिवार क मुख्या से सम्बन्धः

1	स्वयं	6	बहू	11	साला	
2	पुत्र	7	पोता / पोती	12	भतीजी	
3	भाई	8	बहिन	13	भतीजा	
4	पुत्री	9	जेठानी / देवरानी	14	अन्य (लिखें)	
5	पत्नी	10	दामाद			

2.0 सामाजिक समूह विवरण

2.1 परिवार का प्रकार

1	संयुक्त	2	एकल	3	विस्तृत (एक्स टेन्डेड	
	5		•		6 (1	

2.2 जातिगत संरचना

1	अनुसूचित जाति	3	अन्य पिछड़ी जाति	
2	अनुसूचित जन जाति	4	उच्च जाति	

3.0 परिवार का विवरणः

3.1 कृपया निम्न मदों का विवरण दें (कृपया घर के मुखिया से शुरु करें, घर का मुखिया सबसे अधिक उम्र का होगा चाहे वह विवाहित हो या अविवाहित या कुछ कमाता हो या न कमाता हो)

क	परिवार के सदस्यों का नाम	उम्र	परिवार के मुखिया से संबंध	लिंग पुरुष 1 स्त्री 2	वैवाहिक स्थिति	शैक्षिक स्तर	हुनर का ज्ञान	सामान्य कार्य कलाप	कार्यका प्रकार मुख्य 1 सीमान्त 2	व्यव	
										मुख्य	गौण
(1)	(2)	(3)	(4)	(5)	(6)	(7)	(8)	(9)	(10)	(11)	(12)
1											
2											
3											
4											
5											
6											
7											
8											
9											
10											
12											
13											
14											
15											
16											
17											
18											
19											
20											
21											
22											
23											
24											
25											

कोड यहां से देखकर करें

परिवार के मुखिया से संबंध के लिए कोड

	<u> </u>				
1	स्वयं	6	बहू	11	साला
2	पुत्र	7	पोता / पोती	12	भतीजी
3	भाई	8	बहिन	13	भतीजा
4	पुत्री	9	जेठानी / देवरानी	14	अन्य (लिखें)
5	पत्नी	10	दामाद		

वैवाहिक स्थिति के लिए कोड

1	विवाहित	6	अलग–अलग	7	बिछुड
			(बिना किसी		गये / उजड़ गये
			कानूनी कार्यवाही		
			के)		
2	अविवाहित	5	विधवा		
3	तलाक शुदा	6	विधुर		

शैक्षणिक स्तर के लिए कोड

1	निरक्षर	6	दसवी कक्षा तक	11	अन्य (लिखें)
2	स्कूल के बिना पढ़ने	7	बारवी कक्षा तक	99	लागू नहीं होता
	लिखने की जानकारी				
3	शिक्षित स्कूल में जा रहे है	8	स्नातक		
4	प्राईमरी कक्षा तक	9	स्नातकोत्तर		
5	आठवीं कक्षा तक	10	व्यावसायिक		

सामान्य क्रिया कलाप के लिए कोड

1	रोजगार	4	विघार्थी	7	स्कूली उम्र का बच्चा
					किन्तु स्कूल नहीं जाता (6 व र्ज्ञ या उससे अधिक आयु के)
2	बेरोजगार	5	वृद्व / सेवा निवृत	8	विकलांग
3	घर का कार्य	6	बच्चा (स्कूल न जाने वाले 6 वर्ष स कम	9	अन्य (लिखें)
			आयु के)		

मुख्य व सीमान्त मजदूर की परिभाषा

- मुख्य (यदि वर्ष में 183 दिनों या इससे अधिक दिनों तक कार्य करते हैं) सीमान्त (यदि वर्ष में 183 दिनों से कम कार्य करते है) 1.
- 2.

व्यवसाय के लिए कोड

1	कृषि कार्य / काश्तकार	6	सरकारी नौकरी	11	अन्य (लिखे)
2	खेतीहर मजदूर	7	प्राइवेट नौकरी		
3	कृषि पर आधारित कार्य जैसे पशुपालन, मधुमक्खी	8	उघोग एवं व्यापार		
	पालन आदि				
4	गैर खेतीहर मजदूरी जैसे ईट, पत्थर, सड़क कार्य आदि	9	व्यावसायिक (डाक्टर,, इंजिनियर, आदि)		

4.0 भूमि का उपयोग

कृपया निम्न जानकारी दें, 4.1

भूमि का प्रकार	स्वयं की कुल	आर.ओ.डब्लू. में आने वाली भूमि का
	भूमि	क्षेत्रफल
सिंचित (स्थानीय माप में)		
असिंचित (स्थानीय माप में)		
बाग–बगीचा (स्थानीय माप में)		
घरवारी भूमि (वर्ग मीटर में)		
अन्य (लिखें)		

क्या आपके पास इस प्रभावित भूमि के अलावा भूमि है। 1.हां 2.नहीं यदि हां, प्रश्न संख्या 4.2 में है तो इस प्रकार की भूमि का माप (एकड़ में) —————— 4.2

परिवार की आमदनी 5.0

कृपया अपने परिवार की पिछले वर्ष की आमदनी सभी स्त्रोतों से बताये।

Ф.	मद	आमदनी (रुपये में)
अ	कृषि	
1	अपनी भूमि पर खेती से	
2	पांती/बंटाई पर ली गई भूमि से	
3	अतिक्रमण की गई भूमि से	
4	पांती/बंटाई पर ली गई भूमि से	
5	कृषि यंत्रों को किराये पर देने से	
ब	कृषि आधारित व्यवसाय से	
6	दुग्ध उत्पादन, मुर्गी पालन, बकरी पालन, सुअर पालन, भेड़ पालन	
	आदि	
7	उघान से	
स	जंगलात	
8	जलावन इंधन से	
9	जंगल उत्पाद से	
10	कुटीर उघोग से	
11	उघोग एवं व्यापार से	
12	व्यवसाय / पैशा से	
13	सरकारी नौकरी से	
14	प्राईवेट नौकरी से	
15	गैर खेतीहर मजदूरी से	
16	खेतीहर मजदूरी से	
17	किराये से (मकान दुकान आदि से)	
18	अन्य (लिखें)	

ढाँचे का उपयोग (केवल व्यावसायिक ढाँचे के लिए) 6.0

ढाँचे का उपयोग 6.1

2. गोदाम 4. कार्यालय (ऑफिस)

1. दुकान 3. वर्कशॉप

6.2	आप	किस	प्रकार	का	व्यवसाय	कर	रहे	है	I

1	चाय की दुकान	2	ढाबा	17	नाई की दुकान	25	अन्य (लिखें)
2	किराना	10	फल एवं सब्जी	18	धोबी की दुकान		
3	कपड़े की (रेडिमेड)	11	रनैक्स	19	क्लिनिक		
4	कपड़े की (कटपीस)	12	पान / बीडी / सिगरेट	20	मोटल		
5	दवाई	13	साईकिल रिपेयर	21	होटल		
6	ऑटो रिपेयर	14	टायर रिपेयर	22	बिजली का सामान		
7	स्पेयर पार्ट्स	15	टेलरिंग	23	कुटीर उघोग		
8	मिठाई	16	जनरल स्टोर	24	वैल्डिंग		

7.0 सम्पत्ति

7.1 कृपया निम्न सम्पत्ति की जानकारी दे

सामान	कल स्वयं की ईकाईयां (संख्या)	बाजार मूल्य (रुपये में)
बाड़ा / पशु घर		
फार्म हाउस		
पम्प हाउस		
सिंचाई इकाइयां (संख्या)		
ओपिन वेल		
ट्यूबवेल		
लिफ्ट इरिगेसन		
वित्त (फाईनेन्स) रुपये में		
सेविंग एकाउन्ट		
लोंग ट्रम डिपोजिट		
रिकरिंग डिपोजिट		
करेन्ट एकाउन्ट		
अन्य घरेलू सम्पत्ति		
टी.वी. / टेप / रेडियो		
साईकिल / मोटर साईकिल		
जेवर / घड़ी		
फर्नीचर		
बर्तन		
बैलगाड़ी / बुध्धी / उंटगाडी		
लकडी⁄लोहे का हल		
फावड़ा / हंसिया		
ट्रेक्टर / थ्रेसर		
पशुधन		
पशु मुर्गी		
बकरी / भेड़ / सुअर		

8.0 जीवन स्तर (वार्षिक खर्च)

क्रमांक	मद	व्यय (रुपयों में)
1	खाने पर	
2	जलावन / ईधन पर	
3	कपडो पर	
4	स्वास्थ्य (दवाई) पर	
5	शिक्षा पर	
6	आने जाने एवं संचार पर	
7	पर्व / त्यौहार पर	
8	कृषि (जैसे बीज, खाद, पानी, कृषि यंत्र आदि किराये पर)	
9	अन्य (लिखें)	
10	कुल	

9.0 कर्ज

9.1 कृपया अपने पिछले वर्ष के कर्जो के बारे में जानकारी दें।

स्त्रोत	कुल कर्ज (रुपयों में)	अदा किया (रुपये में)	शेष (रुपये में)
बैंक से (नाम)			
प्राईवेट कर्जदाता से			
अन्य			

Appendix 3

Table 1.1 Socio-economic Survey Summary

S. No	Types of Business	Head of the Household	Legality	Daily income (in Rs.)	Types of Structure	Area
1	Tea Shop	Bhakshi Singh	No	130	Semi Permanent	Thakur wale kue ke samne, 200' Rajgarh Bypass Road
2	Tea Shop	Chahat khan	No	100	Temporary	200' Road Power Colony
3	Barber Shop	Omprakash Sen	Yes	120	Temporary	200' Road Opp. Khan Hydrolux
4	STD Shop	Vijay kumar	-	100	Semi Permanent	Infornt of Mahinda tractor showroom, Delhi Road
5	Vegetable Shop	Rakesh chand saini	No	50	Semi Permanent	Surya Nagar, Delhi Road
6	Shop	Ashraf	No	100	Semi Permanent	Bhaktal Chowki, Mamoriya Ka Bas, Delhi Road
7	Tea Shop	Kailash	No	100	Semi Permanent	Patoria Ka Bas, Bhaktal Choki, Delhi Road
8	Hotel	Mohar singh	No	200	Semi Permanent	Bhaktal Chowki, Delhi Road
9	Shop	Ratan khan	No	100	Semi Permanent	Bhaktal Chowki, Delhi Road
10	Shop	Annad chand	No	70	Semi Permanent	Bhaktal Chowki, Delhi Road
11	Tea Shop	Shyam lal	No	60	Semi Permanent	Bhaktal Chowki, Delhi Road
12	Cycle Repair	Ghisaram	No	100	Semi Permanent	Case Roli Mode, Delhi Road
13	Fruit Shop	Lalaram	No	110	Semi Permanent	Case Roli Mode, Delhi Road
14	Mandir	Naga baba Mahendra	No	150	Semi Permanent	Mal Khand, Delhi Road Mal Stand
15	Fruit Shop	Aajd Khan	No	100	Temporary	Bagar Tiraha, Ramgarh, Dit.

Table 1.1 Nature of Occupant

Occupant's nature	Percentage
Squatter	93.4
Not squatter	6.6
Total	100.0

Table 1.2 Possession of Legal Document for the Affected Structure

Possession of Legal Documents	Percentage
Yes	6.6
No	93.4
Total	100.0

Table 1.3 Type of Affected Structure

Type of Structure	Percentage
Commercial	93.4
Residential cum Commercial	6.6
Total	100.0

Table 1.4 Nature of Affected Structure within ROW

Nature of Affected Structure	Percentage
Semi Permanent	80
Temporary	20
Total	100.0

Appendix 4

Policy Framework and Entitlements

A. Policy and Legal Framework

1. The policy framework and entitlements for the Program are based on national laws: *The Land Acquisition Act*, 1894 (LAA, amended in 1984) the National Resettlement and Rehabilitation Policy, 2007 (NRRP); and ADB's *Policy on Involuntary Resettlement*, 1995. The salient features of Government and ADB polices are summarized below.

1. Government Policy

a. National Resettlement and Rehabilitation Policy, 2007

2. The NRRP stipulates the minimum facilities to be ensured for persons displaced due to the acquisition of land for public purposes. The objectives of the Policy are:

- (i) to minimize displacement and to identify non-displacing or least displacing alternatives;
- (ii) to plan resettlement and rehabilitation of project affected families (PAFs) or project affected households (PAHs), including tribal and vulnerable households;
- (iii) to provide improved standard of living to PAFs or PAHs; and
- (iv) to facilitate a harmonious relationship between the requiring body and PAFs.

3. Though NRRP is applicable for projects where over 400 PAFs in the plains or 200 PAFs in hilly or tribal areas are displaced, the basic principles can be applied to resettling and rehabilitating PAFs regardless of the number affected. NRRP's provisions are intended to mitigate adverse impacts on PAFs. While key principles of NRRP are similar, and for some items go beyond ADB's Policy on Involuntary Resettlement (1995), NRRP excludes linear projects (which acquire only narrow strips of land). Linear impacts and temporary linear impacts (which is the likely impact of the Program) are not covered by NRRP. Further, there is no law on resettlement in the country. The law relating to the acquisition of privately owned immoveable property is the Land Acquisition Act of 1894 (LAA, amended 1984) discussed in the following section.

b. Land Acquisition Act, 1894

4. The LAA provides a framework for facilitating land acquisition in India. LAA enables the State Government to acquire private land for public purposes. LAA ensures that no person is deprived of land except under LAA and entitles APs to a hearing before acquisition. The main elements of LAA are:

- Land identified for the purpose of a project is placed under Section 4 of the LAA. This constitutes notification. Objections must be made within 50 days to the District Collector (DC, the highest administrative officer of the concerned District).
- (ii) The land is then placed under Section 6 of the LAA. This is a declaration that the Government intends to acquire the land. The DC is directed to take steps for the acquisition, and the land is placed under Section 9. Interested parties are then invited to state their interest in the land and the price. Under Section 11, the DC will make an award within one year of the date of publication of the declarations. Otherwise, the acquisition proceedings shall lapse.

- (iii) In case of disagreement on the price awarded, within 6 weeks of the award, the parties (under Section 18) can request the DC to refer the matter to the Courts to make a final ruling on the amount of compensation.
- (iv) Once the land has been placed under Section 4, no further sale or transfer is allowed.
- (v) Compensation for land and improvements (such as houses, wells, trees, etc.) is paid in cash by the project authorities to the State Government, which in turn compensates landowners.
- (vi) The price to be paid for the acquisition of agricultural land is based on sale prices recorded in the District Registrar's office averaged over the three years preceding notification under Section 4. The compensation is paid after the area is acquired, with actual payment by the State taking about two or three years. An additional 30 percent is added to the award as well as an escalation of 12 percent per year from the date of notification to the final placement under Section 9. For delayed payments, after placement under Section 9, an additional 9 percent per annum is paid for the first year and 15 percent for subsequent years.

2. ADB's Policy on Involuntary Resettlement, 1995

5. The three important elements of ADB's involuntary resettlement policy are (i) compensation to replace lost assets, livelihood, and income; (ii) assistance for relocation, including provision of relocation sites with appropriate facilities and services; and (iii) assistance for rehabilitation to achieve at least the same level of well-being with the project as without it.

6. For any ADB operation requiring involuntary resettlement, resettlement planning is an integral part of project design, to be dealt with from the earliest stages of the project cycle, taking into account the following basic principles:

- (i) Involuntary resettlement will be avoided whenever feasible.
- (ii) Where population displacement is unavoidable, it should be minimized.
- (iii) All lost assets acquired or affected will be compensated. Compensation is based on the principle of replacement cost.
- (iv) Each involuntary resettlement is conceived and executed as part of a development project or program. APs need to be provided with sufficient resources to re-establish their livelihoods and homes with time-bound action in co-ordination with civil works.
- (v) APs are to be fully informed and closely consulted.
- (vi) APs are to be assisted to integrate economically and socially into host communities so that adverse impacts on the host communities are minimized and social harmony is promoted.
- (vii) The absence of a formal title to land is not a bar to ADB policy entitlements.
- (viii) APs are to be identified and recorded as early as possible to establish their eligibility, through a census which serves as a cut-off date, and prevents subsequent influx of encroachers.
- (ix) Particular attention will be paid to vulnerable groups including those with out legal title to land or other assets; households headed by women; the elderly or disabled; and indigenous groups. Assistance must be provided to help them improve their socio-economic status.
- (x) The full resettlement costs will be included in the presentation of project costs and benefits.

c. Comparison of Borrower's Policy with the RF

7. The NRRP represents a significant milestone in the development of a systematic approach to address resettlement issues in India. LAA, 1894 however gives directives for acquisition of land in public interest and provides benefits only to titleholders. Table 1 presents a comparison of Government polices (LAA and NRRP) in comparison with the RF which is consistent with ADB's involuntary resettlement policy.

	Policy Principles	LAA	NRRP	Remarks	Compliance of proposed RF with ADB's IR Policy
1.	Involuntary resettlement should be avoided where feasible.	×□	✓ []	LAA is applicable wherever private land is to be acquired by Government for public purpose.	This is addressed in the RF. The locations for project components have been identified in such a manner that IR is avoided to the extent possible. These IR impacts shall be further minimized during detailed designs.
2.	Where population displacement is unavoidable, it should be minimized by exploring viable project options.	×□	•	LAA is applicable wherever private land is to be acquired by Government for public purpose.	This is addressed in the RF. The locations for project components have been identified in such a manner that IR is avoided to the extent possible. These IR impacts shall be further minimized during detailed designs.
3.	If individuals or a community must lose their land, means of livelihood, social support systems, or way of life in order that a project might proceed, they should be compensated and assisted so that their economic and social future will generally be at least as favorable with the project as without it. Appropriate land, housing, infrastructure, and other compensation, comparable to the without project situation, should be provided to the adversely affected population, including indigenous groups, ethnic minorities, and pastoralists who may have usufruct or customary rights to the land or other resources taken for the project.	×	✓ □	According to the ADB's IR policy full RP is required when 200 or more people will experience major impacts. A Short RP is required when resettlement is insignificant when less than 200 people will experience major impacts. According to the NRRP, RP should be prepared when it involves resettlement of more than 500 families (roughly about 2,000 persons) in plain areas and 200 families (roughly about 1,000 people) in hilly areas, Desert Development Programme (DDP) blocks, areas mentioned in Schedule V and Schedule VI of the Constitution of India.	The RF addresses the IR impacts. The entitlements to the APs are outlined in the Entitlement Matrix.
4.	Any involuntary resettlement should, as far as possible, be conceived and executed as a part of a development project or program and resettlement plans should be prepared with appropriate timebound actions and budgets. Resettlers should	×	• .	According to the ADB's IR policy full RP is required when 200 or more people will experience major impacts. A Short RP is required when resettlement is insignificant when less than 200 people will experience major impacts.	The RF addresses the IR impacts. The entitlements to the APs are outlined in the Entitlement Matrix.

 Table 1: Comparison Between the Borrower's and ADB's Involuntary Resettlement Policy

	Policy Principles	LAA	NRRP	Remarks	Compliance of proposed RF with ADB's IR Policy
	be provided sufficient resources and opportunities to reestablish their homes and livelihoods as soon as possible.			According to the NRRP, RP should be prepared when it involves resettlement of more than 400 families (roughly about 2,500 persons) in plain areas and 250 families (roughly about 1,250 people) in hilly areas, Desert Development Programme (DDP) blocks, areas mentioned in Schedule V and Schedule VI of the Constitution of India.	
				LAA does not provide for resettlement. However, it specifies the time limit for acquisition, though the project / program for which it is conceived need not necessarily be time-bound.	A time-bound action plan and implementation schedule for the IR activities is outlined. The key RP activities are identified and the responsibilities for the same outlined.
5.	The affected people should be fully informed and closely consulted on resettlement and compensation options. Where adversely affected people are particularly vulnerable, resettlement and compensation decisions should be preceded by a social preparation phase to build up the capacity of the vulnerable people to deal with the issues.	×	•	LAA recognizes only titleholders, who are to be notified prior to acquisition.	Consultations have been carried out with APs. This will be further consolidated by the RP implementing NGO. The plan for information disclosure in the project, including the RF.
6.	Appropriate patterns of social organization should be promoted, and existing social and cultural institutions of resettlers and their hosts should be supported and used to the greatest extent possible. Resettlers should be integrated economically and socially into host communities so that adverse impacts on host communities are minimized. One of the effective ways of achieving this integration may be by extending development benefits to host communities.	×	•	-	This is addressed in the Entitlement Matrix.
7.	The absence of formal legal title to land some affected groups should not be a bar to compensation. Affected persons entitled to compensation and rehabilitation should be identified and recorded as early as possible, preferably at the project identification stage, in order to prevent an influx of illegal encroachers, squatters, and other nonresidents who wish to take advantage of such benefits. Particular attention should be paid to the needs of the poorest	×	✓ □	LAA provides for every affected person to receive a notification prior to acquisition and for a hearing in case of any objection. Acquisition under the Act is permitted within one year from the date of declaration of intent to acquire, failing which, the process has to start again. LAA does not regard non- titleholders as APs. The <i>Rajasthan Urban Housing</i> and Habitat Policy, 2006 aims	The process for verification of impacts and establishing the eligibility of the APs is outlined in the RF.

	Policy Principles	LAA	NRRP	Remarks	Compliance of proposed RF with ADB's IR Policy
	affected persons including those without legal title to assets,, female-headed households and other vulnerable groups, such as indigenous peoples, and appropriate assistance provided to help them improve their status.			to provide tenurial rights to urban slum dwellers with special emphasis on persons belonging to scheduled castes, scheduled tribes, weaker sections, physically handicapped and widows. This is consistent with recognizing those without legal titles and the vulnerable.	
8.	The full costs of resettlement and compensation, including the costs of social preparation and livelihood programs as well as the incremental benefits over the "without project" situation, should be included in the presentation of Project costs and benefits.	×	•	According to the ADB's IR policy full RP is required when 200 or more people will experience major impacts. A Short RP is required when resettlement is insignificant when less than 200 people will experience major impacts. According to the NRRP, RP should be prepared when it involves resettlement of more than 500 families (roughly about 2,500 persons) in plain areas and 250 families (roughly about 1,250 people) in hilly areas, Desert Development Programme (DDP) blocks, areas mentioned in Schedule V and Schedule VI of the Constitution of India.	The RF addresses the IR impacts. The entitlements to the APs are outlined in the Entitlement Matrix.
				The NRRP's concept of replacement cost is not clearly defined. However, the NRRP does consider various compensation packages to substitute the losses of APs.	This is addressed in the Entitlement Matrix
9.	To better assure timely availability of required resources and to ensure compliance with involuntary resettlement procedures during implementation, eligible cots of resettlement and compensation may be considered for inclusion in Bank loan financing for the project, if requested.	×	✓ []	-	The impacts have been assessed and RP costs according to the entitlement matrix have been worked out. These costs are included in the Project Costs.

Appendix 5

Public Consultations

5.2.1 Issues Discussed

- (i) The proposed Sewer lines are aimed to cover all wards and areas of the city
- (ii) Livelihood affected households shall be given assistance in the mode of cash compensation
- (iii) As far as possible local people shall be employed by the contractor during construction work
- (iv) Due safety measures shall be taken during actual construction work
- (v) Sewerage work to be confined within existing ROW
- (vi) Compensation package to be determined at the local market price in the event of land acquisition (if any)
- (vii) Willingness to shift in nearby places of Mobile kiosk/vendors

5.2.2 People's Perceptions about the Project

The overall benefits of the project as per the local residents recorded during public consultation and field survey are:

- (i) This project will ensure smooth canalization and discharge of domestic liquid effluents
- (ii) This in turn stop or reduce to significant level of the accumulation of waste and faecal matters on surface
- (iii) The project would ensure reduction in the incidence of waterborne diseases such as diarrhea and hepatitis
- (iv) This project will ensure hygienic conditions in the city and save the water bodies from pollution.

The mitigation efforts, which have been included in the project design, are focussed on minimizing land acquisition and resettlement and enhancing the positive impacts of the project. Measures taken to reduce social impact and displacement include:

- (i) Efforts have been made to acquire government land only for the sub-project
- (ii) All possible efforts have been made during detailed design to protect wells/irrigation units/land and built up properties, which are falling within the proposed construction zone from acquisition by shifting the alignments wherever this is desirable and feasible
- (iii) The contractor will be encouraged to provide employment opportunities during the construction period, on a priority basis, to suitably qualified affected persons (APs) who have been identified under this RP
- (iv) IPMU will be encouraged to provide employment opportunities to some of the APs during the subsequent operation and maintenance period after the project has been commissioned
- (v) R&R compensation will be provided by IPMU to minimize any unavoidable impacts
- (vi) During construction work adequate free passageway access will be ensured by contractor
- (vii) The contractor shall provide with safe and convenient passage for vehicles, pedestrians and livestock at all time.

- (viii) After completion of work, the contractor shall restore all the areas disturbed by them for the works.
- (ix) The RP suggests the provision of creation of employment for local affected people therefore it should be priority to engage local work force rather than migratory laborers.
- (x) The contractor as per mandate is required to comply with all the precautions as required for the safety
- (xi) The contractor will carry out all the work without unreasonable noise and disturbance
- (xii) The contractor will take all reasonable precautions to prevent silting, erosion of beds and banks, pollution of surface as well as underground water, etc.
- (xiii) Children below the age of 14 years shall be restricted to involve in the construction activities therefore it should be ensured by contractor no child labour will be engaged in construction related activities.

Appendix 6

Consultation and Disclosure

A. Consultation

1. Consultations will be held with special emphasis on vulnerable groups. Encouraging public participation in consultations informs the public of the Program and serves as a venue for the public to express their opinion on priorities which the Program should address.

The key stakeholders to be consulted during RP implementation and Program implementation includes:

- (i) all APs, including vulnerable households;
- (ii) program beneficiaries;
- (iii) host populations in resettlement sites;
- (iv) elected representatives, community leaders, and representatives of community-based organizations;
- (v) local NGOs;
- (vi) local government and relevant government agency representatives; and
- (vii) Program staff, IPMU, IPIU, and consultants.

2. Consultations conducted during RP implementation will identify help required by APs during rehabilitation. Continuing involvement of those affected by sub-projects is necessary in the resettlement process. The IPIU will ensure that APs and other stakeholders are informed and consulted about the sub-project, its impact, their entitlements and options, and allowed to participate actively in the development of the sub-project. This will be done particularly in the case of vulnerable APs, who will be encouraged to choose options that entail the lowest risk. This exercise will be conducted throughout the sub-project—during preparation, implementation, and monitoring of sub-project results and impacts.

3. The implementing NGOs will ensure that views of APs, particularly those who are vulnerable, related to the resettlement process are looked into and addressed. The NGOs will ensure that APs consulted are informed of the outcome of the decision-making process, and will confirm how their views were incorporated. Since resettlement is a continuous process and baseline data/information will be collected, the implementing NGO will regularly update the baseline information.

B. Disclosure

4. Information was and continues to be disseminated to APs for the sample subprojects. Finalized RPs will be disclosed in ADB's website, IPMU websites, and IPIU or town websites; and information dissemination and consultation will continue throughout program implementation.

5. The IPIU SDS will conduct consultations and disseminate information to all APs.

6. RPs will be translated into the local language and made available at offices of the: (i) Urban Local Bodies (ULBs); (ii) relevant local government line agencies; and (iii) IPMU and IPIUs. RPs will also be kept in the public libraries, accessible to citizens as a means to disclose the document and at the same time creating wider public awareness.

7. The RF and RPs will be disclosed in the following websites: IPMU, IPIU, State Government, local governments, and ADB. The IPMU will issue notification of implementation start dates for each sub-project. The notice will be issued by the IPMU in

local newspapers one month ahead of implementation. This will create awareness of project implementation. The IPMU and IPIUs will provide information on IR policies and features of the RP. Basic information such as sub-project location, impact estimates, entitlements, and implementation schedule will be presented in the form of a brochure that will be circulated among APs. Posters containing basic RP information will also be posted in different localities to increase awareness. Copies of RP summaries will be kept in the IPMU and IPIU offices and will be distributed to any AP consulting on resettlement issues. The RF will be made available in local language during public meetings. This will enable stakeholders to provide inputs on the resettlement process, prior to award of civil work contracts.

8. An intensive information dissemination campaign for APs will be conducted by the IPIU with assistance from the implementing NGO at the outset of RP implementation. All the comments made by the APs will be documented in the sub-project records and summarized in sub-project monitoring reports. A summary of consultation and disclosure activities to be followed for each sub-project are in Table 1.

Program Phase	Activities	Details	Responsible Agency
Investment	Mapping of the Program	Area to be mapped, clearly	IPMU in coordination with DC's
Program Bridging	areas	showing survey numbers of	offices and other local bodies.
Phase		titleholders of land/property	
		proposed for acquisition	
	Stakeholder identification	Cross section of stakeholders to	IPMU and IPIUs in consultation
		be identified in order to facilitate	with stakeholders.
	Des sus es la character et	their participation in the Program.	SDS and RS from IPMU. IPMU
	Program/sub-project information dissemination;	Leaflets containing information on the Program and sub-project to be	may seek the assistance of
	Disclosure of proposed	prepared.	CAAP consultants for leaflet
	land acquisition	Public notice issued in local	preparation.
		newspapers (and disclosed on	Notice will be issued from the
		IPMU/IPIU websites) including	DC's office.
		survey numbers and names of	SDS IPMU and SDS IPIU to
		titleholders for land to be acquired	disclose on the web.
		concurrent with consultation with	
		titleholders.	
	Stakeholder consultations	Further consultations with	SDS IPIU and NGO.
		affected titleholders and	
		households. Consultations with	
		non-titled APs and other	
		stakeholders during sub-project	
RP	SIA surveys	scoping. Surveys to be conducted.	IPIU to conduct surveys.
Preparation Phase	SIA Sulveys	Summary RF to be disclosed in	SDS IPIU to disclose RF to
		local language though printed	stakeholders (including making
		materials to APs particularly those	it available in IPMU/IPIU offices
		who are vulnerable and other	and government agency
		stakeholders.	offices), SDS IPMU to disclose
			on the web.
	Formulating compensation	Conducting stakeholder	SDS IPIU and NGO.
	and resettlement	consultations particularly APs in	
	assistance measures	and reflecting issues raised in	
		revised RP.	
	Disclosure of final	Provision of RPs to all	SDS IPMU, and SDS IPIU to
	entitlements and	stakeholders particularly APs.	disclose on the web.
	rehabilitation packages	Conducting consultations and	SDS IPIU and NGO to conduct
		distributing local language versions of the summary RP.	consultations.
RP Implementation	Disclosure of RP	Review and approval of RP by	EA to provide ADB with RP for
Stage		EA.	review and approval.
Oldgo		Review and approval of RP by	SDS IPMU, and SDS IPIU to
		ADB.	disclose on the web.
		Web disclosure of the RP.	
	Consultation with APs	Consultations with APs.	NGO with monitoring from IPIU

Table 1: Consultation and Disclosure Activities

Program Phase	Activities	Details	Responsible Agency
	during RP implementation		and external agency.